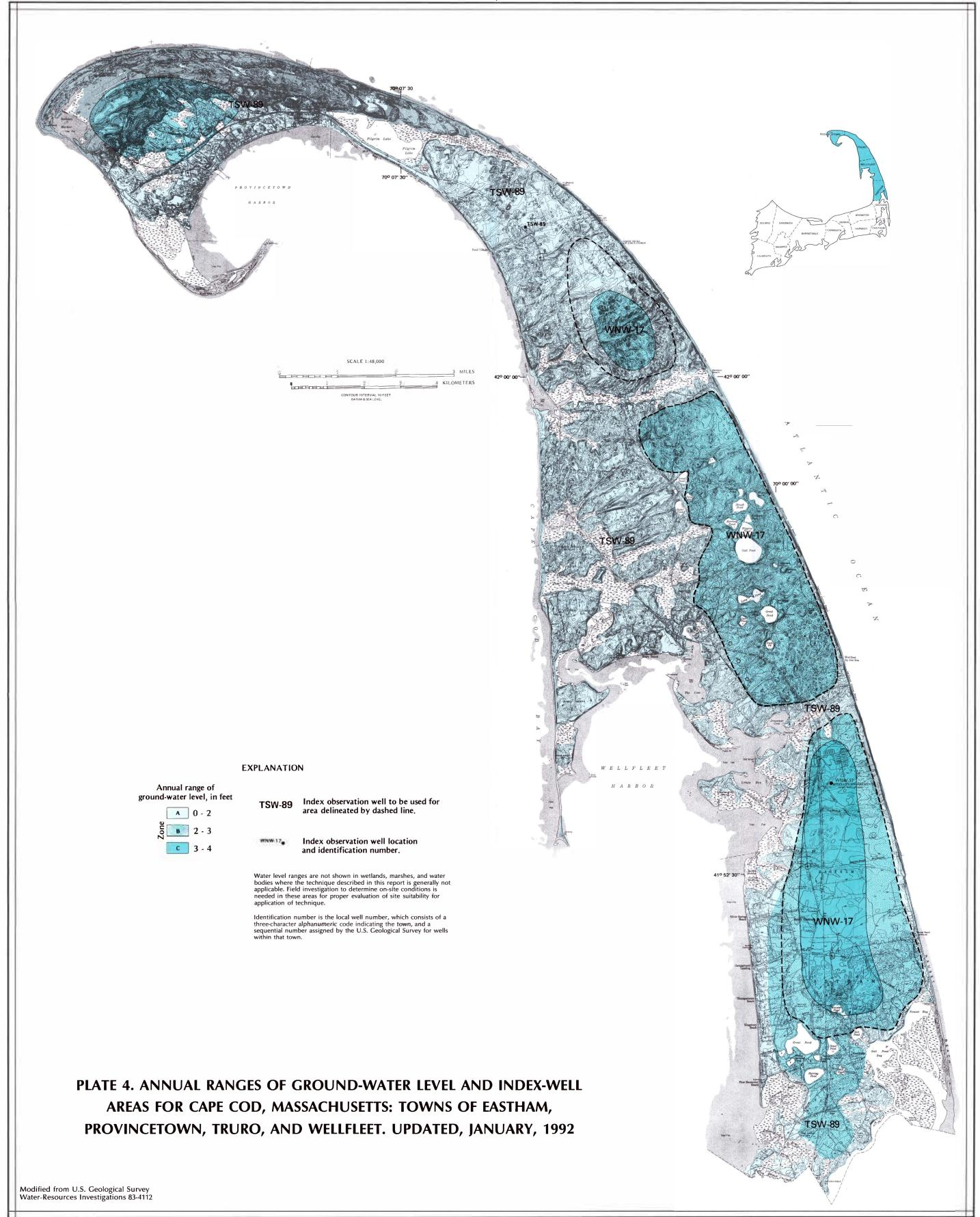


PLATE 2. ANNUAL RANGES OF GROUND-WATER LEVEL AND INDEX-WELL AREAS FOR CAPE COD, MASSACHUSETTS: TOWNS OF BARNSTABLE AND YARMOUTH. UPDATED JANUARY, 1992.



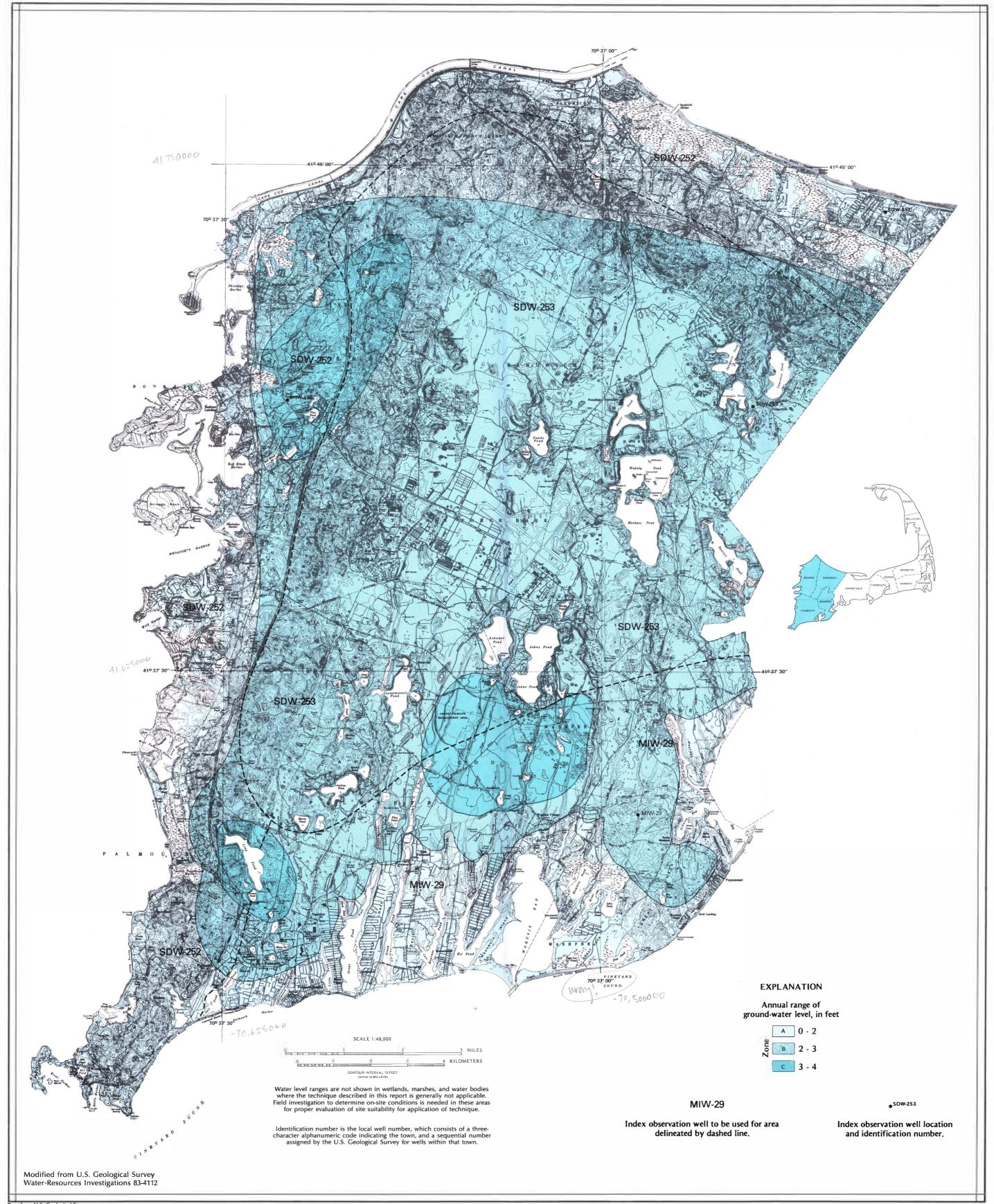
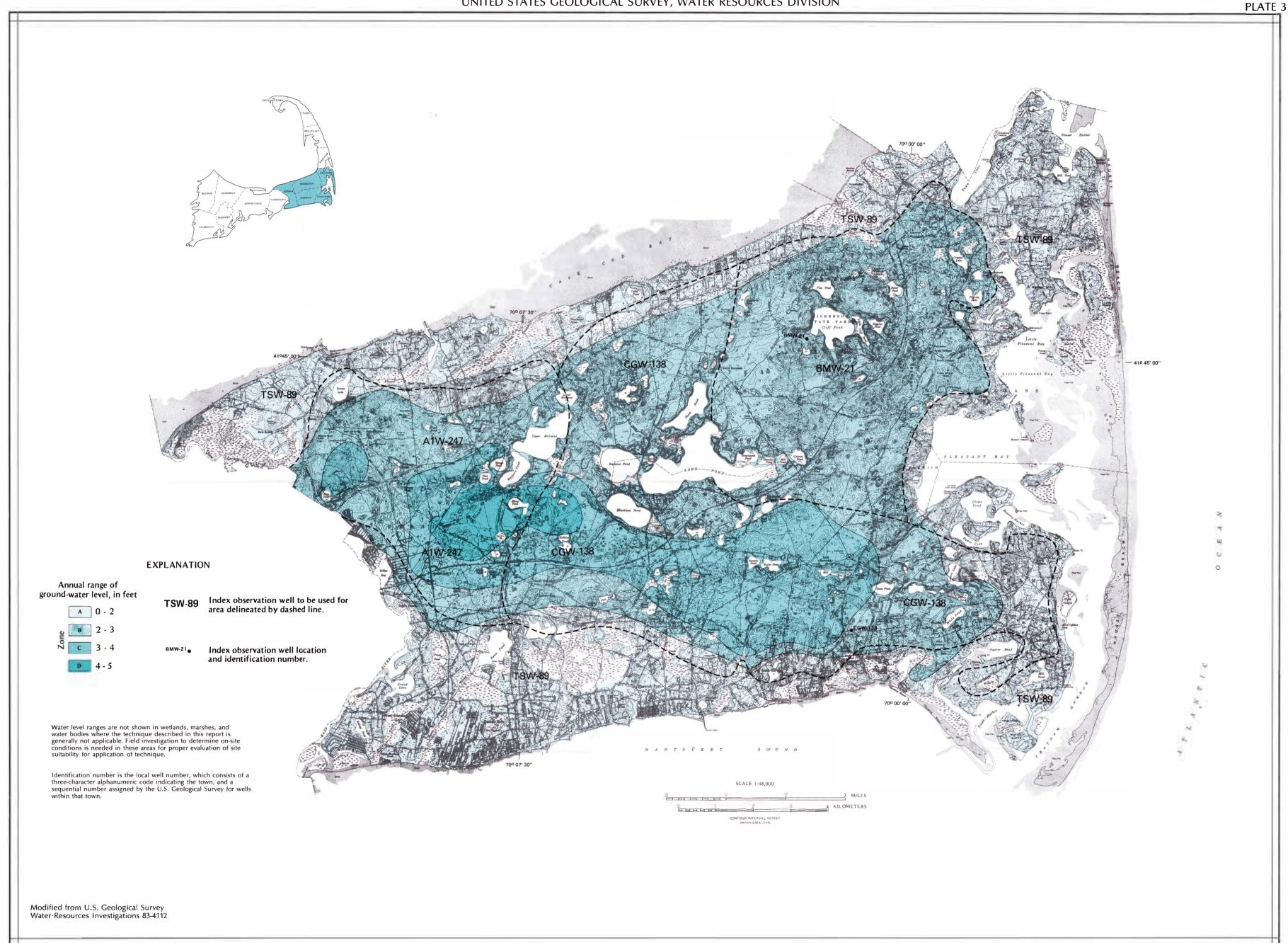


PLATE 1. ANNUAL RANGES OF GROUND-WATER LEVEL AND INDEX-WELL AREAS FOR CAPE COD, MASSACHUSETTS: TOWNS OF BOURNE, FALMOUTH, MASHPEE, AND SANDWICH. UPDATED, JANUARY, 1992.

INTERIOR_GEOLOGICAL SURVEY RESTON VA ... 1984 ... WRAD?



Base from U.S. Geological Survey 1:24,000 quadrangles.